
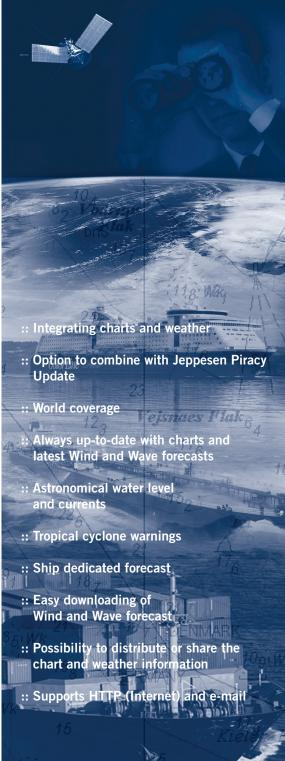
C-MAP WeatherNav Weather Navigation for Professionals

Combining electronic charts and weather forecasting

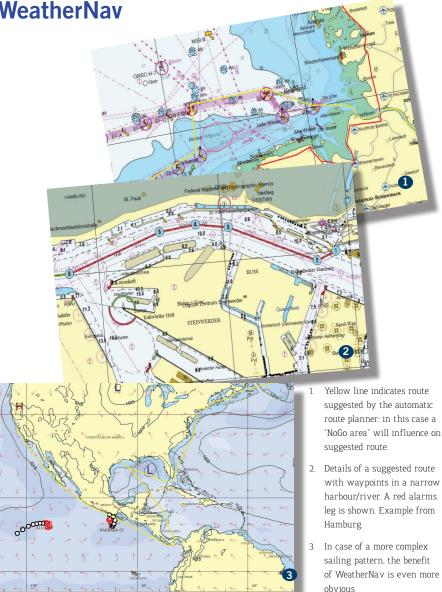
The primary goal for Jeppesen Marine is to provide navigators around the world with all nautical information necessary for safe navigation. By merging C-MAP electronic charts and the most accurate Wind and Wave forecast available into the chart display systems, the possibility to plan the optimal sea route for a safe voyage is right at your fingertips.





jeppesen.com/marine

C-MAP WeatherNav



ADVANTAGES WITH C-MAP WEATHERNAV

- An integrated solution suggesting a safe route taking into consideration information from C-MAP electronic charts and our premium quality weather service
- Can be combined with Jeppesen Piracy Update and Automatic Route Planner
- Astronomical water level and current vectors for all major ports
- Tropical cyclone warnings shown as a map overlay, or integrated into the route planer. Updated every 30 minutes if new info is available
- Ship dedicated forecast; by setting your own alarms for critical weather you will easily detect and plot severe weather along your route or as chart overlay
- Easy downloading and browsing of Met-Ocean data
 a true One Click Download!
- Highly compressed files for download using C-MAP's CM-93/3 compression
- Possibility to distribute or share the chart and weather information. Printing, saving and emailing have been made easy
- Takes full advantage of C-Map's global electronic charts, including ENC and the C-MAP Chart Update Service, by Internet or Email
- Always up-to-date with charts and latest wind and wave conditions
- A user friendly and integrated communication module to facilitate download by HTTP (internet) or four E-Mail connections (File attachment, Defined in/out folder, SMTP/ POP3 or MAPI)

SUPPORTING APPLICATIONS

ECDIS and **ECS** based on C-Map SDK 4.3. For latest overview of compatible ECDIS and ECS supporting SDK 4.3, please visit: http://www.c-map.no/ecdis.asp

OceanView 4.0

A powerful chart viewer and planning software to provide an easy exchange of geo-referenced, nautical and weather information between multiple users. OceanView 4.3 supports the full range of C-Map Weather-Navigation and electronic charts, both C-Map Professional and ENCs.

OceanView 4.x can also be used as a Weather application only, i.e. not having to subscibe for detailed electronic charts.

FACTS AND SPECIFICATIONS

Global Met-Ocean Parameters

Pressure, Wind, Temperature, Dew Point, Clouds, Precipitation, as well as Height, Direction and Period of Total Waves and Swell

Additional Parameters

Current, Sea Water level, Water temperature, Ice Concentration and Satellite Wind observations.

Tropical Cyclone Warnings

Official warnings from The World Meteorological Organisation as overlay and used in route planning.

Historical data

- Online access to three months of Historical
 Observations
- Online access to three months of Historical Forecast

Subscription Areas

World, Large (6400 Sq. degrees), Medium (400 Sq. degrees). The download area can be moved (follow ship) globally without restrictions.

PRODUCT SUPPORT

For product support, please contact: safenav@jeppesen.com

For prices, terms and conditions: info.marine@jeppesen.com

FOR MORE INFORMATION

Jeppesen Norway AS P.O.Box 212 N-4379 EGERSUND Norway Telephone: + 47 51 46 47 00 Telefax: + 47 51 46 47 01 info.marine@jeppesen.com www.jeppesen.com/marine